
MUNICIPAL PLANNING AND DEVELOPMENT DATA & REPORTING EVENT

Transforming places together

May 26, 2023







Jeff Lamb Director, Planning Systems Esri Canada



Clarity from MMAH and an update from AMO.



Consensus through online and in-room facilitated exercises.



Dialogue on data and reporting challenges and opportunities to work together.

How will we achieve it?



Clarity 10:00 am - 11 am

PERSON	DESCRIPTION
Neil Garbe Town of Oakville	Welcome to the Town of Oakville and explanation of the leadership role the Town has taken.
Graham Chernoff MMAH	A further explanation of Ontario Regulation 73/23, why they asked for specific data and what they hope to achieve.
Amber Crawford AMO	A presentation on the need for openness in planning and development and the need for trusted data and standardized measures.
Julie Millson York Region	A demonstration of their data exchange, reporting and council recommendations.

Consensus 11 am - 12

PERSON	DESCRIPTION
Jeff Lamb Esri Canada	Summary of key findings from our 33 meetings and a presentation of the prototype dashboard.
All Participants	A group exercise (in-room and virtual) to rank outcomes and identify challenges to meeting legislative requirements.

Dialogue 12:20 pm -1:30 pm

PERSON	DESCRIPTION
Jeff Lamb Esri Canada	Summary of findings from in the room and virtual session showing the boards and dashboard.
Lina Marinova Town of Oakville	A group sharing and discussion about common themes, trends, quick wins and next steps to working together to solve big challenges.

What you will get from today...



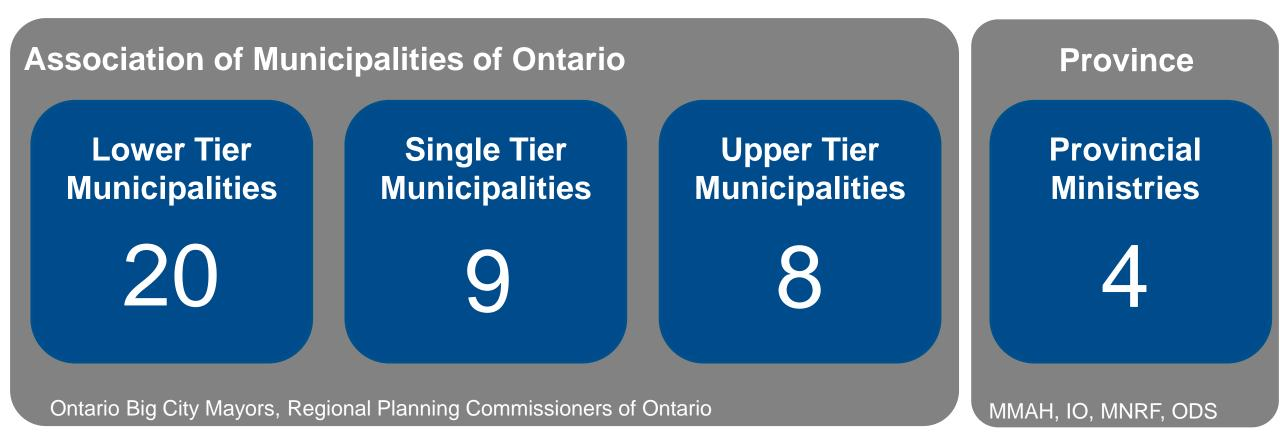


All the notes

Shared Experience



Ranked Measures



OAKVILLE



In the event of an emergency.



The facilities are located...

For those on the phone, this will be a 2-hour event.



This session is being recorded and all materials will be shared openly.



TOWN OF OAKVILLE

Neil Garbe Commissioner of Community Development

Transforming places together



Land acknowledgement





Oakville Community Profile

OAKVILLE

COMMUNITY OVERVIEW

Oakville's high quality of life has attracted a community of talented, diverse, highly educated individuals. Compared to surrounding municipalities, Oakville has one of the highest percentages of residents with bachelor-level or higher education in the GTA.

74,685

Oakville residents identify different languages as their mother tongue. The most common include Mandarin, Arabic, Spanish, Urdu, and Portuguese.²

84%

Residents aged 25-64 have a post-secondary degree or diploma, surpassing regional, provincial, and national averages.²

OAKVILLE COMMUNITY PROFILE 3



COMMUNITY OF INNOVATION

The strength of Oakville's innovation ecosystem is fueled by award-winning Sheridan College talent, local companies pushing the boundaries of new technology, and community organizations dedicated to helping companies accelerate their growth.

SHERIDAN COLLEGE

Sheridan's Faculty of Animation, Arts and Design is Canada's largest and most innovative art school, with over 40,000 graduates leading in their respective industries that include animation, game design, music theatre, and illustration. Sheridan's School of Animation has long been recognized as one of the top schools in the world, and its talented alumni are high in demand by some of the best studios in the business, including Disney/Pixar, Netflix, and Corus Entertainment.

SIEMENS MINDSPHERE APPLICATION CENTER (MAC)

Siemens Canada opened its first MindSphere Application Center (MAC) in Canada at its headquarters in Oakville. The MAC supports the digital transformation of the utility, infrastructure, and industry by bringing people and expertise together, harnessing data, and testing critical solutions. The Center helps to de-risk the innovation process by providing partners access to experts and technologies to think big in a secure space while exponentially increasing the scale and speed of their solutions.

HALTECH

Halton's Haltech Regional Innovation Centre empowers innovation companies to reach their full potential through education, advisory services, and strategic connections. Haltech accelerates the development of companies from the startup through to scale-up stages. Advisory services are delivered across a wide variety of areas, including value proposition design, sales and marketing, finance.



2 Statistics Canada 2021 Census. 3 Environics Analytics. 2022 Estimates

Transforming Places Together



Focus Areas



Improving Data & Information Management



Streamlining the endto-end digital journey



Visualizing development and its impact



Transformation through collaboration and partnerships Our property development digital plan vision is to create a more livable Oakville, keeping up with urbanization, citizen demands, and legislative changes through innovation, resilience, data, and technology.

City Information Modeling



Ontario Regulation 73/23 - Municipal Planning Data Reporting

Official Plan Amendment

Zoning Bylaw Amendment

Site Plan

Minor Variance

Land Severance (Consent)

Plan of Subdivision

Plan of Condominium

CIHA

MZO


Strategic Growth Areas

Employment Areas

Employment Area Conversions

Major Transit Station Areas

Settlement Area Boundaries



MINISTRY OF MUNICIPAL AFFAIRS AND HOUSING

Graham Chernoff Senior Policy Advisor

Transforming places together



Ontario Regulation 73/23 – Municipal Planning Data Reporting

Meeting with Esri Canada and Town of Oakville

Ministry of Municipal Affairs and Housing May 26, 2023



Municipal Planning Data Reporting Regulation

On April 6, 2023, Ontario Regulation 73/23 – Municipal Planning Data Reporting – was filed and came into effect. The same day, the government also introduced Bill 97, Helping Homebuyers, Protecting Tenants Act, 2023.

The regulation requires 29 of Ontario's largest and fastest-growing municipalities to report information on planning matters to the Ministry of Municipal Affairs and Housing on a quarterly and annual basis.

- Planning application data is due on a quarterly basis.
- Geospatial data is due on an annual basis.

Category	Planning Matter
Planning Application Data	Official Plan Amendment Applications, Zoning Bylaw Amendment Applications, Site Plan Applications, Minor Variance Applications, Land Severance (Consent) Applications, Plan of Subdivision Applications, Plan of Condominium Applications, Community Infrastructure and Housing Accelerator (CIHA) Orders, Minister's Zoning Orders (MZOs)
Geospatial Data	Areas identified as a Strategic Growth Area with a minimum target, Employment Areas, Employment Area Conversions, Major Transit Station Area Boundaries, Settlement Area Boundaries

Objective

- The ministry intends to establish efficient and accurate data collection and management practices that would enable the ministry to:
 - 1. Help close informational gaps and give the government the ability to assess and monitor trends over time;
 - 2. Provide insight into planning performance across Ontario; and
 - 3. Provide the government consistent and accurate data that could be used to help support evidenced-based decisions on future housing and planning policies.
- The municipal planning data reporting regulation is one of the tools we can use to achieve these objectives.
- With both quantitative and qualitative policy objectives and goals, obtaining municipal level data is essential to monitor changes and demonstrate progress.



Background

- The regulation is made under the authority of section 64 of the Planning Act, which was amended in 2022 to enable the Minister of Municipal Affairs and Housing to require municipalities and planning boards to report information on planning matters.
- Prior to the implementation of the regulation, MMAH did not compile or require municipalities to report on key housing, planning, and land use metrics needed to support timely, informed and evidence-based decisions on land use planning policy or to monitor implementation of existing policies (e.g., the Provincial Policy Statement).
- The government has been making changes through its Housing Supply Action Plans to improve the land use planning process and to encourage housing development. However, it is challenging to measure the success of these changes to the land use planning framework and initiatives already undertaken without accurate and complete data.



Next Steps

- MMAH recognizes the work on O. Reg. 73/23 is just beginning. Achieving efficient and accurate data collection and management will require MMAH to support municipalities in their compliance with the regulation.
- MMAH provided impacted municipalities with guidance materials to support the quarterly and annual reporting requirements. These documents complement the regulation by providing sample templates and instructions on how to format the data.
- However, MMAH staff are investigating additional options that may be more efficient in supporting municipalities with their reporting responsibilities under O. Reg. 73/23.



THANK YOU

Questions?

planningdata@ontario.ca



ASSOCIATION OF MUNICIPALITIES OF ONTARIO

Amber Crawford Senior Advisor

Transforming places together



Building Stronger Communities A message from Alex Miller



From Individuals

To Organizations

To Networks of Organizations

 \bigcirc

 \bigcirc

0

igle

DATA SHARING WITHIN YORK REGION

MAY 26, 2023 Municipal Planning and Development: Data & Reporting Event



A DATA SHARING OVERVIEW



DATA CO-OP FUNDAMENTALS

PARTNERING TO SERVE THE SAME RESIDENTS: YORKINFO PARTNERSHIP



Facilitates the exchange and sharing of data and resources with our local municipalities, school boards and conservation authorities. In the past five years, YorkInfo Partnership has saved partners:

More than \$700,000

by partnering on procurements for orthophotography/LiDAR and Teranet

XING

More than \$160,000

by providing access to relevant training









EG







Stouffville



VAUGHAN



Kichmond

24

THE DATA CO-OP: AN INTERNATIONALLY RECOGNIZED SOLUTION

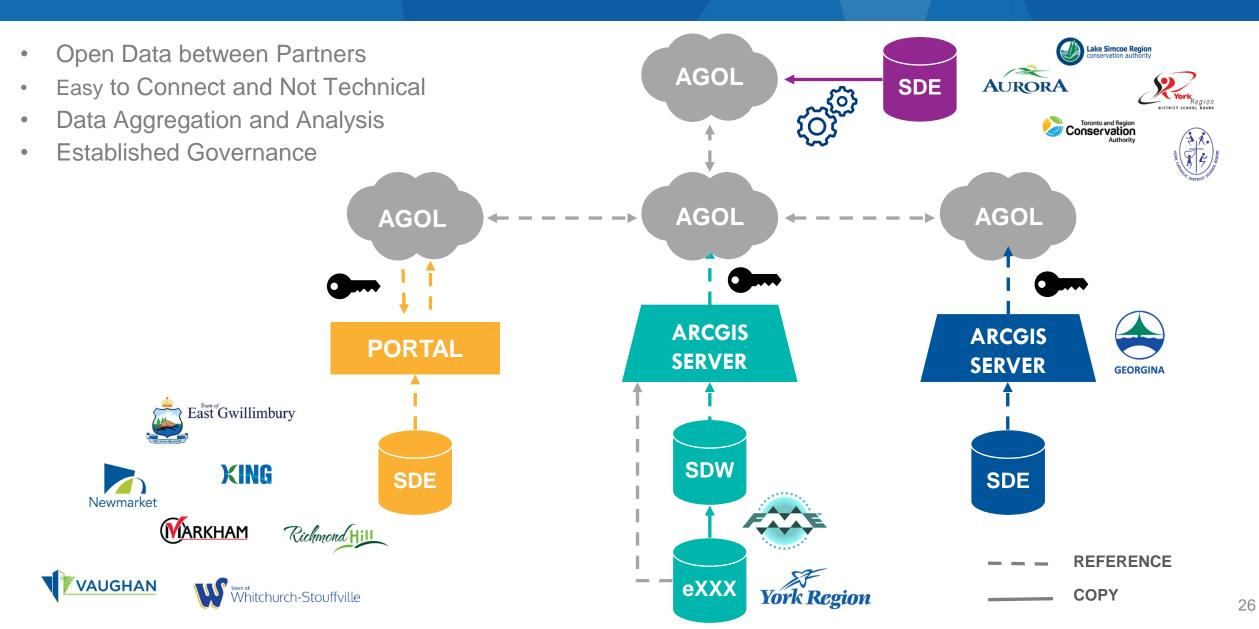


- Interest at multiple levels of government
- Ongoing knowledge sharing sessions and presentations to:
 - Canadian Revenue Agency
 - Statistics Canada
 - o Manitoba
 - o Alaska, Oregon, Washington
 - o London, Australia

"York Region's work represents a pattern worth repeating across Canada as well as the world. Their innovations exemplify how geospatial data can be shared and integrated, help improve communications and serve as important milestones for GIS users globally."

Jack Dangermond President, ESRI International

STRUCTURED TO HONOUR TECHNOLOGY INDEPENDENCE



STRONG GOVERNANCE AND MUTUAL AGREEMENTS

YORKINFO COMMONS AGREEMENT

BETWEEN:

THE REGIONAL MUNICIPALITY OF YORK (the "Administrator")

and

(the "Member

Whereas, the Administrator is a member and the administrator of the YorkInfo Commons which facilitates the sharing and distribution of data, Applications, and Tools (each as hereinafter defined and collectively defined as "Product") between members of the YorkInfo Commons and other entities that may, from time to time, be approved by the Executive Board (an "Approved Licensee").

Whereas, Public Sector Organizations (as hereinafter defined) are eligible to become members of the YorkInfo Commons Product Exchange.

Whereas, Member agrees that this Membership Agreement is an expression of its intention to participate in the YorkInfo Commons and to collaborate in the sharing of Product with other members to establish the creation and maintenance of a coordinated information infrastructure to enhance sharing opportunities, accessibility to Product, promote public sector efficiency, and reduce duplication of effort and cost.

Whereas, Member wishes to join and participate in the Exchange and share Product with other Members and Approved Licensees.

Whereas, Member and the Administrator are parties to a "Data Exchange Agreement" and wish to terminate the Data Exchange Agreement to permit the sharing of Product pursuant to the terms of this Agreement.

NOW THEREFORE, the parties agree as follows:

1. DEFINITIONS

"Agreement" means this Membership Agreement;

"Application" means any value added program designed for end users;

"Data" a collection of raw facts, figures and statistics related to an object or subject, which can be processed to create useful information consisting of original databases and data layers in any form;

"Executive Board" means the YorkInfo Common's governing body comprised of member representatives;

- Open Data between Partners
- Common standards to facilitate easy sharing and consistent reporting
- · Commitment to actively participate



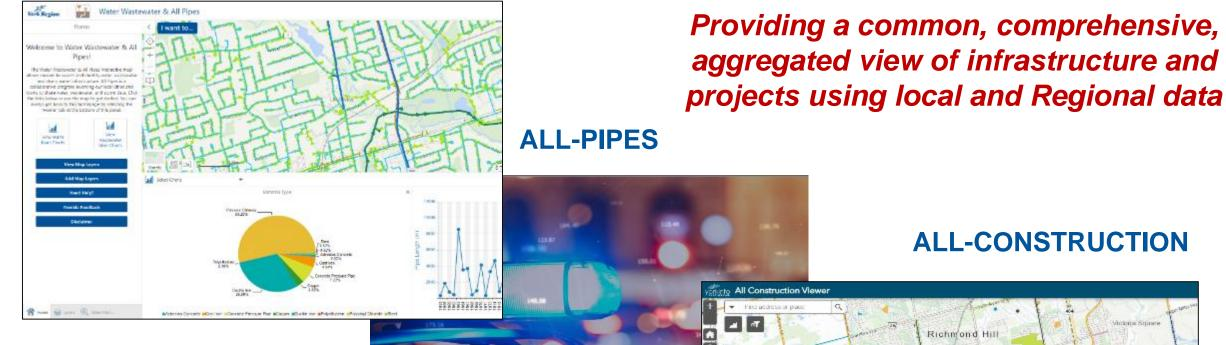
DATA COOPERATIVE GOVERNANCE TABLE OF CONTENTS

Document Control/History
Purpose
D.A.T.A. Cooperative Introduction
Audience
Terms and Definitions
Governance Framework
Responsibilities
Roles and Responsibilities7
Organizational Responsibilities9
Governance Processes
Group Management11
Content Management
User Access management
Guidelines and Standards
User Guidelines
Group Standards
Content Standards and Guidelines
Credit Utilization
Data Security24
ArcGIS Platform Changes
Communication and Notification25
Issue Resolution
Contact25
Appendix A: Definitions
Appendix B: Process Documents and Checklists
Appendix C: Group Description Template
Appendix D: Metadata Controlled Lists

"ALL" DATA BUSINESS CASES

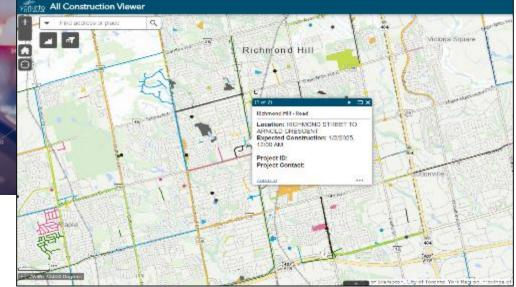
PARTNERING TO SERVE THE SAME RESIDENTS: THE "ALL" STORIES

ALL-ADDRESSES



ALL-CONSTRUCTION

29



- One and two way sharing to meet • all business needs
- Established, mandated • standards makes integration easier
- Strong business case

PLANNING — THE NEXT "ALL"

"ALL PLANNING" : GOALS OF THE STREAMLINE DEVELOPMENT APPROVAL FUND



Building on recommendations of Audit and Accountability Fund (2021)

York Specific Deliverables

DEVELOP Common Planning Data Standards ESTABLISH Common Process and Toolbox ENHANCE Internal Processes BOOST Cross-Organization Data Exchange INCREASE Transparency and Data Quality IMPROVE Customer Experience

STREAMLINED COMMONALITY TO ENABLE SHARING

Construction of the second second

Draft Plan of Official Plan Zoning Bylaw Site Plan Condominium **COLLABORATIVE DEVELOPMENT** of data Subdivision Amendment Amendment standards for applications focusing on Amendment Lot Creation Exemption Temporary Use Major Extension of **MINIMAL REQUIREMENTS ONLY:** Amendment Hold Removal Extension Minor Conditions Exemption Extension Other Amendment THE ALL PARTY AND A DESCRIPTION OF \sim Richmond HI The second second second Heritage ____ Planting Application Parent Line was opposited ORM AURORA IM PLAN APPLICATION FORM I manufacture Development Application Form 1008100 Annual and an annual state The fact has not Application(s) for (Please clearly all application Conception in Are Pr Telecom. Cellicial Plan Ananderent Effect Lot Control Zoning By Low Amendatent Minor Variance Decesing Dy-law Hold Remeval - m -Registers Visco Automatic Networks Temporary Use Amendment diame. the supportant is the true of sectors Income description in the local data Draft Plan of Subdivision: ۲ ing a second sec Partial Rolls THE REAL PROPERTY AND ADDRESS OF TAXABLE El La Crestion El Paurotine El Estension of Candilone Conteent NAME OF COMMON Contratation III P Annalyzer Model Home And also Area is exclude in cloud bread on the Teach E Mais E Moor E Lastration E Arment THE REPORT OF A DESCRIPTION OF A DESCRIP Site Planc YOUF Contraction of the second second LOGO addara Tarada Tabala MARKHAM ful Note second to show the second second in فلنشبوخ ومبعا Company NemetSigning Officer of Company and one SITE PLAN CONTROL APPLICATION Anthreas Phone: Lotting Application Type Chief Colliniaes Are there other Registered Owners? SOLUMN ARE MUSICAR THE REAL PROPERTY AND A DRIVEN AND A a second a support of the second s 19.817 Mangageed incombination Land of Interest to be travel # NEX, please provide apporting documentation Location Stouffville Search Managerian ----and the second **Dal Here** in a 14 state Sale and Poor of 🗌 Company NameOrigining Offices of Company فالاستحداث والمتحاط والوجاد Owner 2000 <u>–</u> Automate XING APPENATION FOR MIT PLAN APPENDE KORE TOWNS AND FLANKING DEPARTMENT Phone Applicant Proposed Development Description "MVP" DEVELOPMENT Project Description india di coment Development Approve Planning Application VAUSHAN B. Pasterial Community
G. Martine C. Handrei
G. Martine C. Handrei
G. Martinez, E. Martinez, C. Manicipal Address Authorized Agent and the he prove had if as it the new **APPLICATION FORM** president in the maps where an manager i sang garangan i sa sa Office Use Only Date Received: CONTROL INFORMATION Proposal Sections 1 Authorization/Declaration 1 Sector in the local sector is a sector 1000101 b) A second set of a second second is the descent of the distribution is a first distribution of the second s second sec second sec Present indicate in other set or 1000 THE RM PAGE Параля Пара Contract.

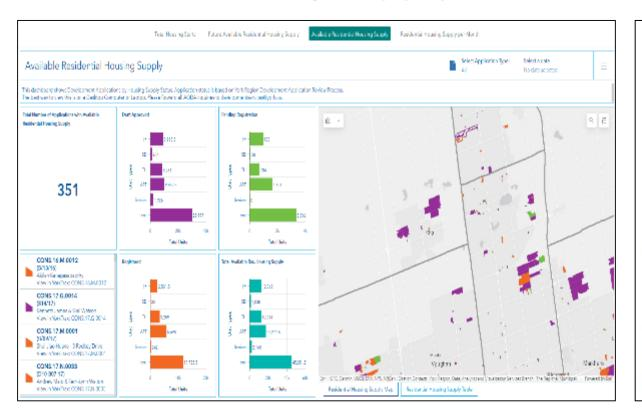
Minor

Variance

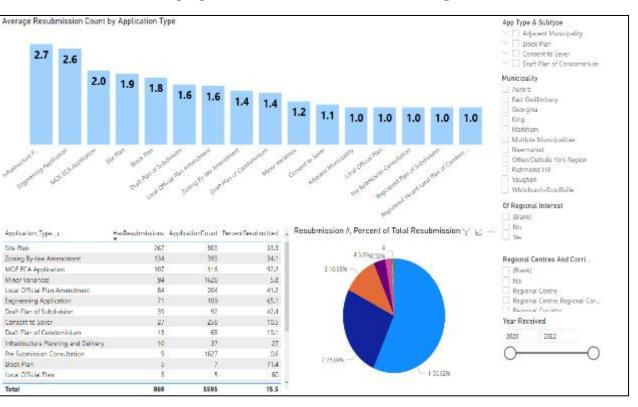
32

REAL-TIME SHARED INSIGHTS FOR ALL

Housing Supply

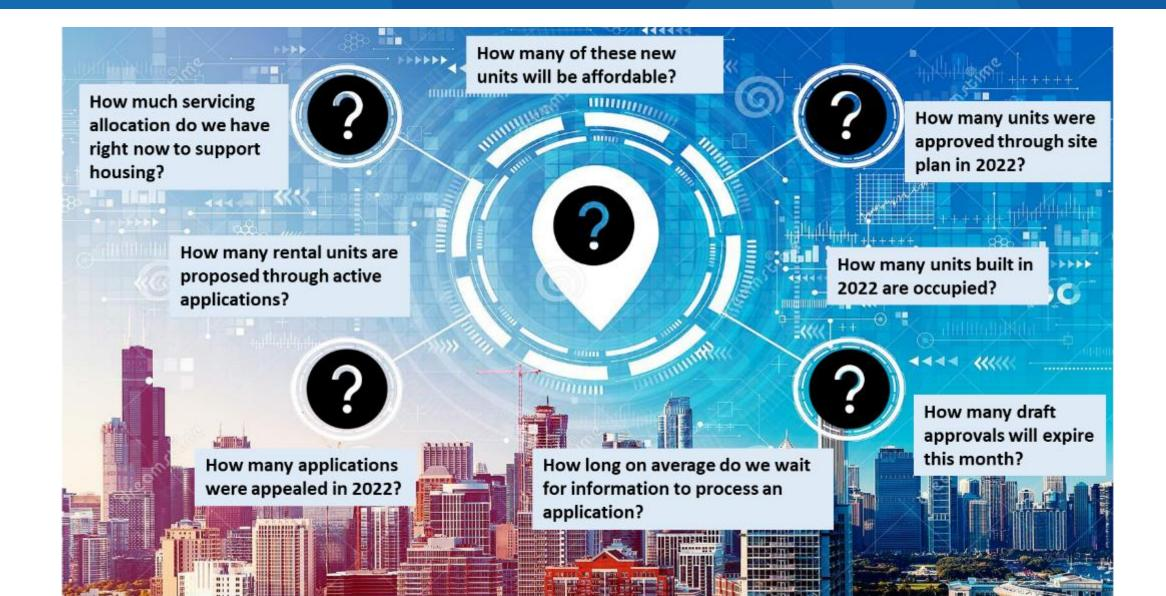


Application Delays



DATA STANDARDS, COMMON PROCESSES AND SHARING WERE KEY TO THIS QUALITY INSIGHT

CONSISTENT ANSWERS TO CRITICAL HOUSING QUESTIONS



DATA SHARING READINESS: A CASE-BY-CASE JOURNEY



Committee of the Whole, April 13, 2023

H.2.3 Streamlining Development Approvals and Supporting Provincial Housing Targets

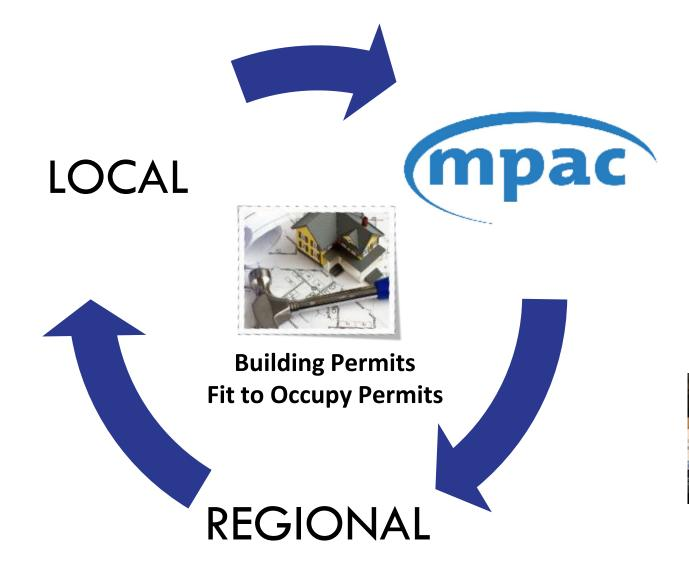
Recommendations

Local municipalities be requested to confirm support for:


 Local development tracking systems to support data exchange and sharing of planning application data with the Region to enable common real-time housing supply and monitoring for Regional servicing capacity allocation.

EXPANDED SHARING THROUGHOUT GOV'T

BUILDING PERMITS: ESTABLISHING A STRONG CYCLE OF SHARING



- MPAC as single consolidated source of truth
- Aggregation/sharing saves time/money
- Consistent provincial big picture view
- Requires reliable data quality
- Educational partnership underway



Housing Supply

Servicing Allocation

Revenue Generation

GOOD GOVERNMENT = OPEN SHARING



THE TAXPAYER / RESIDENT PERSPECTIVE

- Demands best value for tax money spent
- Assumes we are sharing non-sensitive data
- Wants streamlined and collaborative interactions
- Expects efficient delivery of trusted services

POTENTIAL OPEN SHARING PARTNERS

- Provincial Ministries and Municipal Level Gov'ts
- MPAC, Teranet
- School Boards, Conservation Authorities, NGOs
- Federal: Elections Canada, Statistics Canada, Canada Post

Learn more about our Data Co-Op <u>https://www.youtube.com</u> <u>/watch?v=P-4WPaTIwlg</u>

THANK YOU

Julie Millson, Program Manager, Partnerships Data, Analytics and Visualization Services julie.millson@york.ca







s HOME ABOUT US MEDIA ROOM CONTACT US

Ontario's Big City Mayors

Ontario's Big City Mayors (OBCM) is comprised of mayors of Ontario cities with populations of 100,000 or more.

OBCM provides a voice for big city mayors in policy debates that impact Ontario cities. Through policy development, advocacy, discussion and partnerships, Ontario's Big City Mayors support strong and effective cities.

Mayor Bonnie Crombie, Mayor of Mississauga, is the current chair and Mayor Marianne Meed Ward, Mayor of Burlington, is the current Vice-Chair.

+ READ MORE

What's New?

Ontario's Big City Mayors Hold AGM and Conference, Meet with Ministers on Key Municipal Priorities. Posted on Apr 21, 2023

Ontario's Big City Mayors (OBCM) Meets with Deputy Premier and Minister of Health the Honourable Sylvia Jones to Discuss their Health and Homelessness Strategy Posted on Apr.5, 2023

Ontario's Big City Mayors Respond to the Province's 2023 Budget Posted on Mar 23, 2023

+ GO TO MEDIA ROOM



Data Resolution

Whereas the province has created a housing target of 1.5 million homes built in the next 10 years; and

Whereas most OBCM members have individual targets in their municipalities; and

Whereas the province has asked for at least 14 geographic data points to be shared by all municipalities with housing targets; and Whereas the current data sharing process is cumbersome, inefficient, and not collaborative; and

Whereas real-time data sharing between municipalities and the provinces, on a common data exchange platform, would greatly assist municipalities to use their existing technology to achieve their housing targets and provide the public with visibility on progress on this important issue; and

Whereas the province has previously provided funding for the development process through the Streamlined Development Application Fund, among others

Therefore, be it resolved that the OBCM request the province provide funding for municipalities – in particular those with housing targets assigned – to increase capacity in data management, collaboration and sharing, and

And be it further resolved that the province work with staff in each municipality to develop an open and transparent data sharing model.

BACK AT 1115

-





EF



Let's get the creative juices flowing!

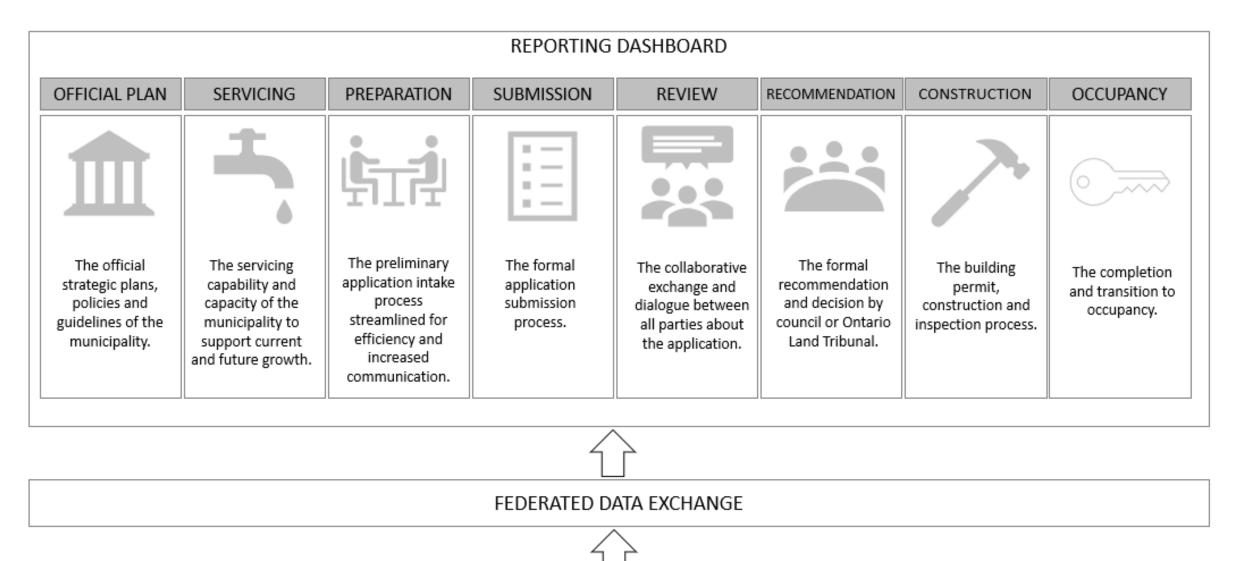


▲+89%_**_**



0000

Phases of Planning and Development

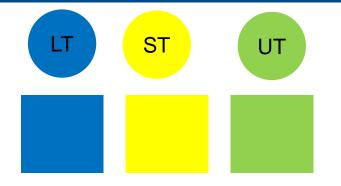


🚯 OAKVILLE

ONTARIO REGULATION 73/23

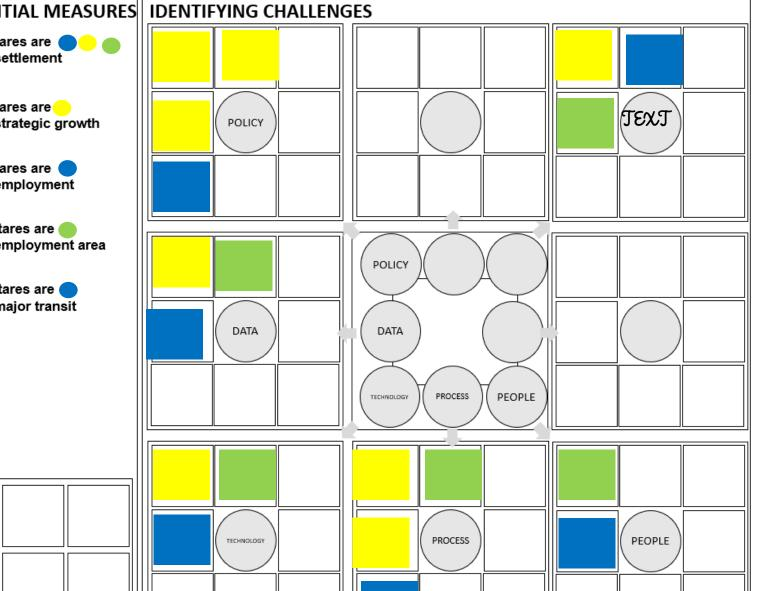
In the room





- 1. Pickup the dots and stickies that match your tier.
- 2. Spread out evenly at the eight stations in the room
- 3. Read the listed measures.
- 4. Add any measures you feel are missing for this phase.
- 5. Put 3 of your dots against the 3 measures that matter to your tier.
- Look at the challenge areas and add any areas you feel are missing.
- 7. List one challenge per sticky in each area using action words.
- 8. Move on to the next station


1 - OFFICIAL PLAN AND ZONING



LIST OF POTENTIAL MEASURES IDENTIFYING CHALLENGES

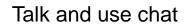
- How many hectares are designated as settlement areas?
- 2. How many hectares are designated as strategic growth areas?
- How many hectares are designated as employment areas?
- 4. How many hectares are designated as employment area conversions?
- 5. How many hectares are designated as major transit station areas?*





Break out into 5 rooms

Be provided a poll





Complete a survey by next Friday.

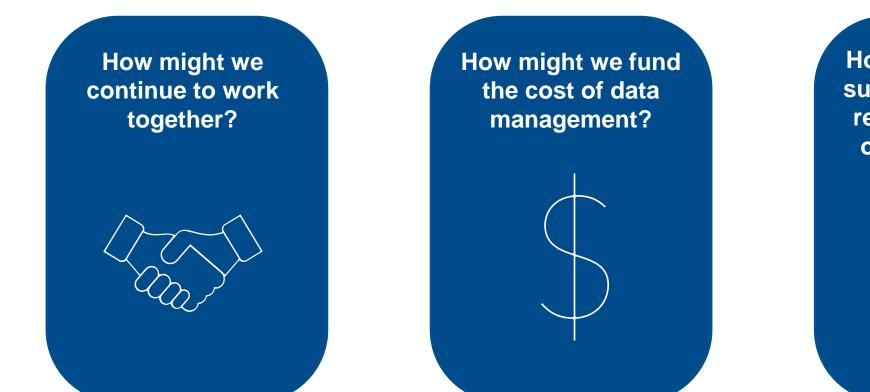
Let's get started!!





LUNCH 12:45





How might we better support others if this regulation expands outside of the 29?



THANK YOU

Please drive safely and have a wonderful weekend!

Transforming places together

